









### Middle Branch Restoration

Baltimore's Next Great Waterfront

Presentation to:

**Coast Smart Council and Adaptation and Resiliency Working Group** 

April 29, 2020



### Our Purpose Today

- Introduce you to this project before design begins
- Communicate our **long-term strategy** and broad vision
- Share **early conceptual drawings** for illustrative purposes
- **Start a conversation** without a specific permitting request
- **Listen** to your comments and concerns
- **Discuss** how to structure the regulatory process:
  - What is the best strategy for simplifying and coordinating regulatory review?
  - Can you **share your preliminary questions** with us in writing before we begin the design?
  - How do we incorporate your input into the design?
  - How often do you want an update as we move forward?





### Design Team By Functions

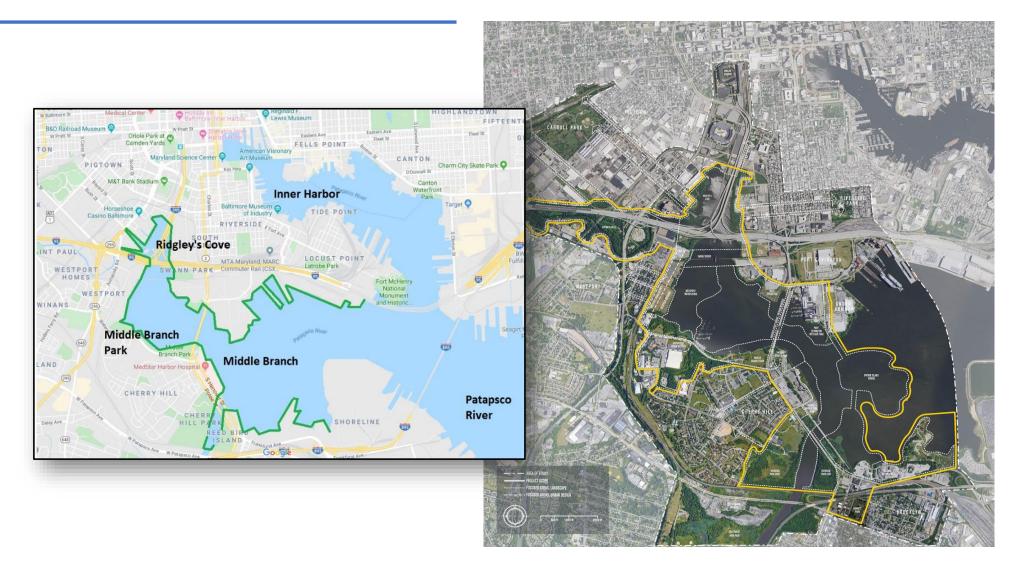


### **Project Goals**

- Reconnect nearby neighborhoods, expand public access to the 11-mile shoreline and avoid displacement of residents.
- Establish a world class park district with free and affordable recreational, cultural and ecological experiences.
- Anchor a regional trail network reaching into nearby counties.
- Promote community-driven and **inclusive development** that protects and enhances the recreational and ecological assets of the Middle Branch.
- Restore a healthy environment by creating major new wetlands, marshlands, islands and strategies to prevent flooding.
- Demonstrate on a large scale the creative use of dredge material to improve water quality and create mitigation offsets as a source of innovative financing.



### Master Plan Boundaries: 11 Miles of Shoreline

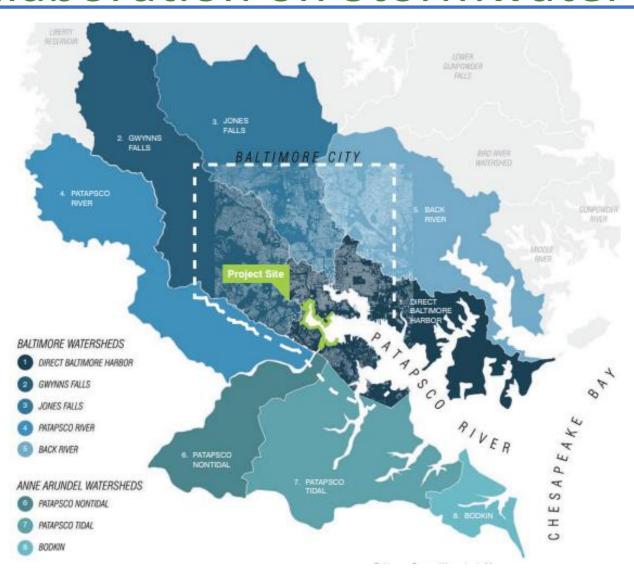


### Neighborhoods' Front Door

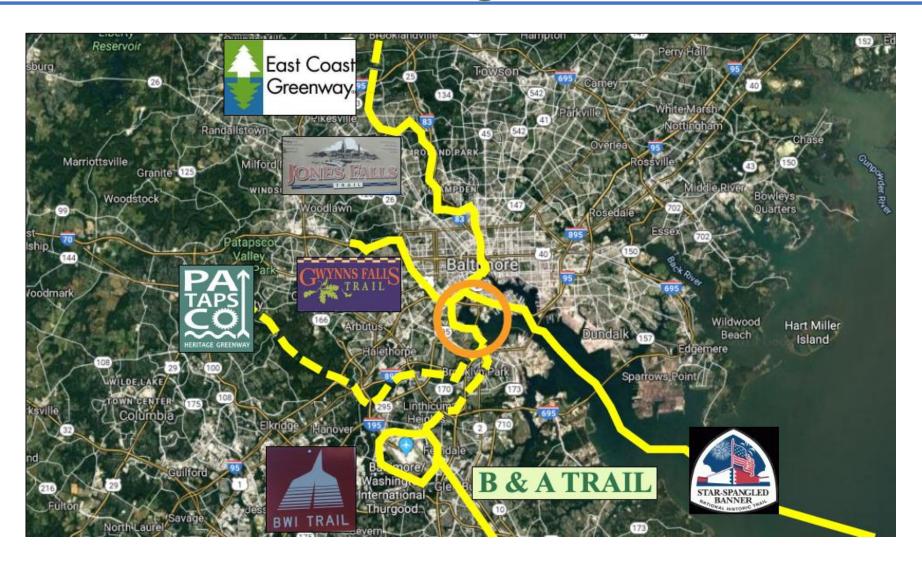




## A Regional Amenity and Opportunity for Collaboration on Stormwater and Habitat



### The Heart of the Regional Trail Network



### Middle Branch Master Plan

### Phase 1 – Invited Competition April-May 2019

- 11 Firm portfolios reviewed;
- 5 Firms requested to submit team qualifications;
- 3 Teams invited to submit competition proposals;
- 1 Team (West 8) selected for recommendation to City





### Process to Date: Intense Public Engagement

#### TOP 10 PRIORITIES FOR THE MIDDLE BRANCH WATERFRONT

- Trash & litter/Water quality improvement
- Affordable recreation activities, programs and events for all ages
- 3. Convenient public access to the waterfront from neighborhoods
- 4. Seamless access around the waterfront for pedestrians and bikers
- Improved transit infrastructure (multi-modal and regional)
- 6. Diverse water-based recreation (paddling, fishing and crabbing, etc.)
- 7. Network of safe, well-lit roadways and sidewalks
- 8. Affordable neighborhoods (development without displacement)
- 9. Enhanced and well-maintained natural spaces (trees, habitat areas, public art, etc.)
- 10. Cultural and historic activities that tell the stories of the neighborhoods on the waterfront and the people who lived there

## Three Juried and Community Reviewed Proposals from World-Class Firms



### Jury Selects West 8









### Planetizen The Architect's Newspaper

of Its Waterfront Means for Existing **Communities** 



What Baltimore's Plan to Redesign 11 Miles West 8 Wins Middle Branch Competition to Revitalize **Baltimore's Waterfront** 

> Transforming the Waterfront into Baltimore's 'Blue Green Heart'

**Ecological Revitalization Planned for Baltimore's Waterfront** 






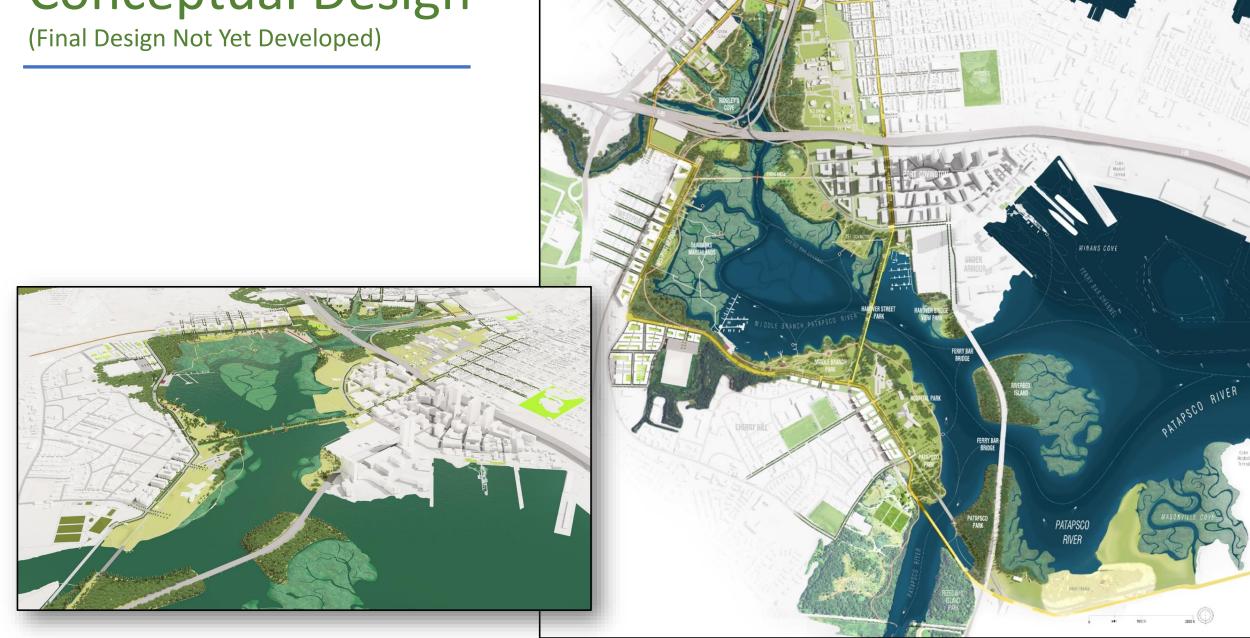
# Middle Branch Master Plan


Phase 1 – Vision Plan


- ✓ Major Themes & Program Elements
- **✓** Opportunities
- ✓ Works in Progress

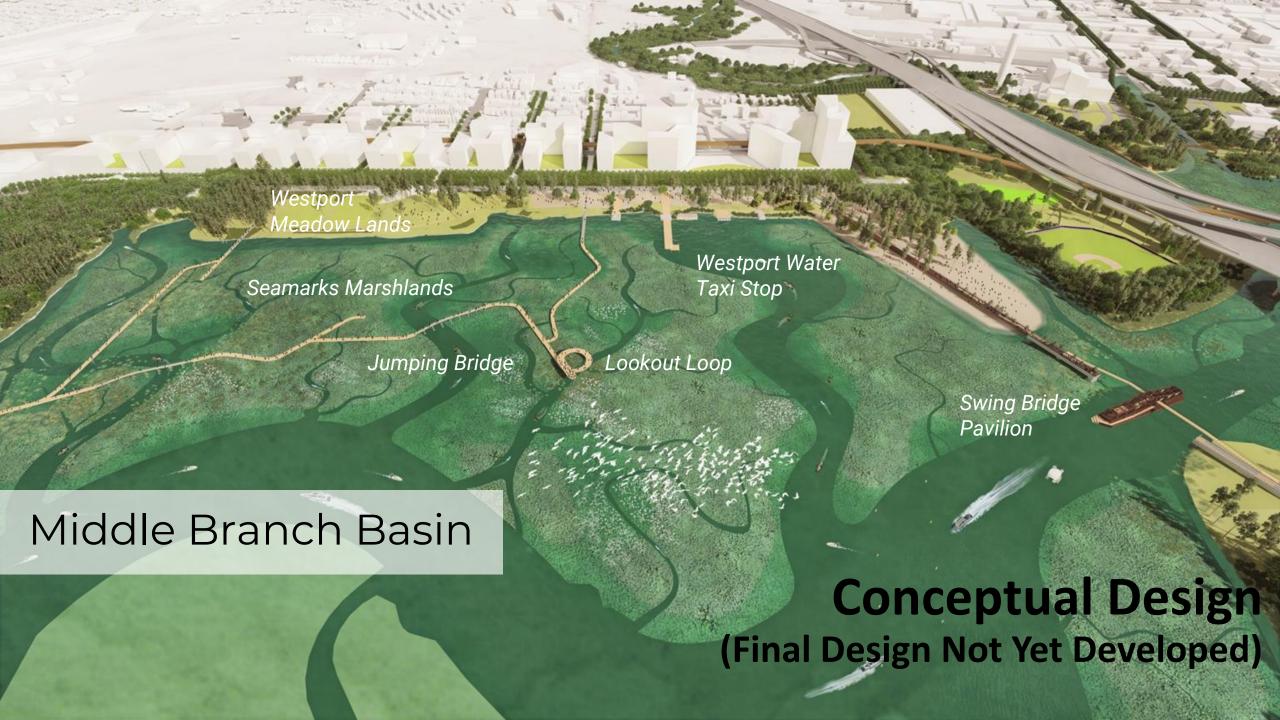


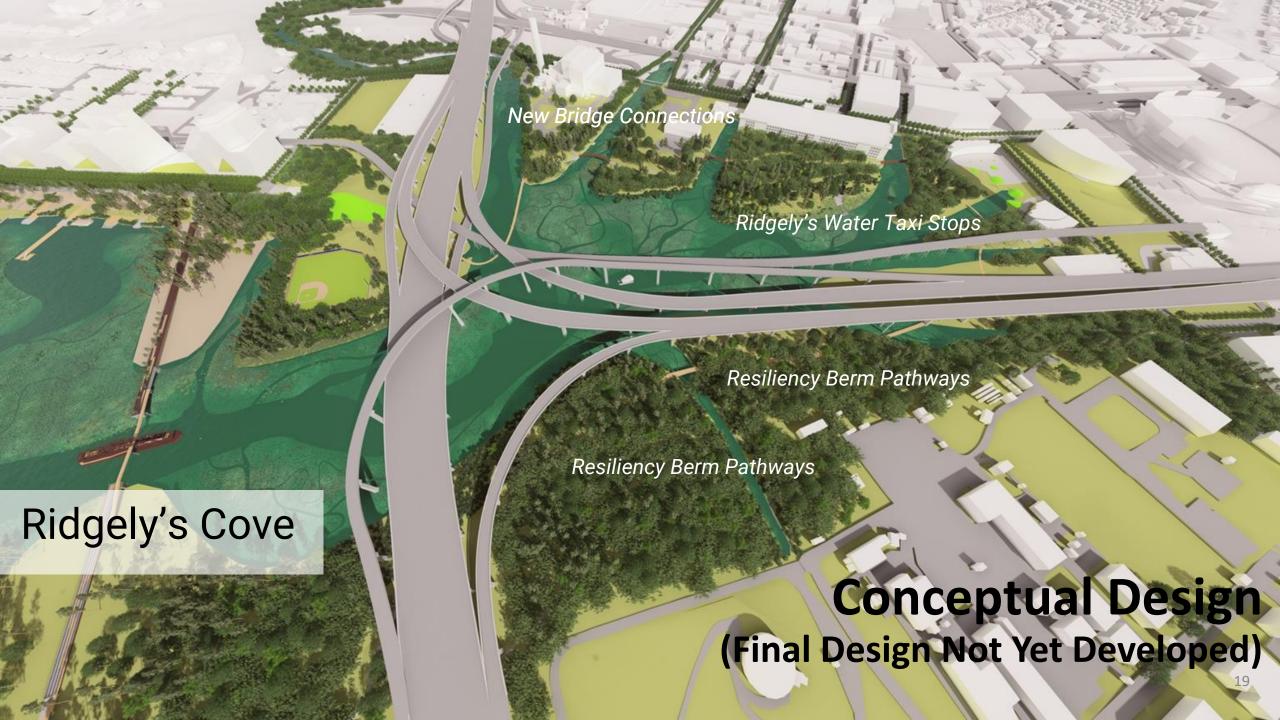
### Conceptual Design

















### Potential Project: Crossing the Water



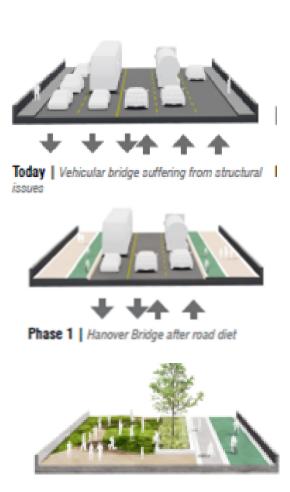




Potential Connection to CSX Swing Bridge

## Long Term Opportunity: Hanover Street Bridge Reimagined and Replaced





### Unlocking Development Opportunities



- Westport Waterfront
- Waterview Warehouse
- Port Covington
- Casino Entertainment District

### Beneficial Use of Dredge Material

Middle Branch could use an estimated **one million** Cubic Yards to create wetlands, marshlands and islands.

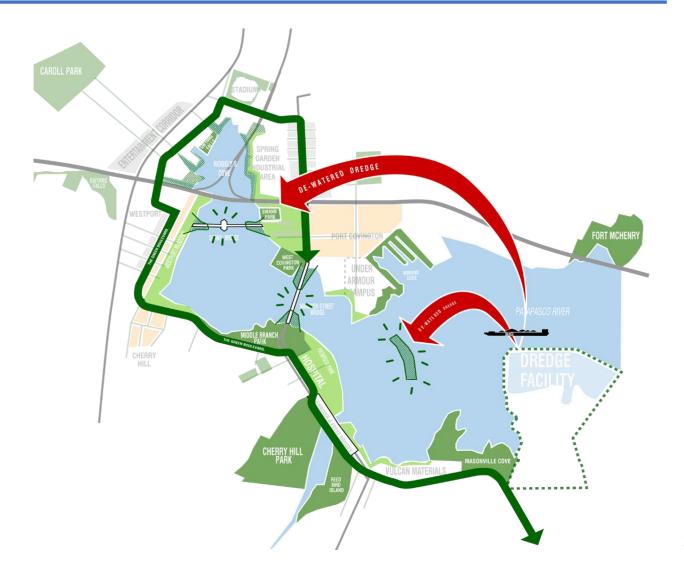
An estimated **4.7 million** Cubic Yards is dredged yearly in the Bay and C&D Channels.





### Conceptual Approach to Beneficial Use

If allowed, uncontaminated dredge material from private or public sources could be moved hydraulically or transported from DMCFs to create wetlands.



### Works in Progress

\$25 million Middle Branch Fitness and Wellness Center – Break Ground in 2020





\$600,000 Trash Wheel– Installation Summer 2020

#### **NEWSROOM**

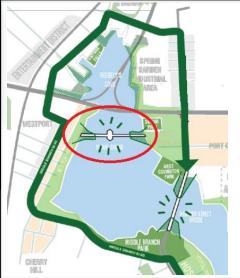
MedStar Harbor Hospital Secures Grant for Bike and Pedestrian Path

Path is Part of Larger Revitalization Effort for the Middle Branch Waterfront

\$500,000 Grant to Design trail linking BWI and Gwynns Falls Trail.

Ongoing: Baltimore Office of Sustainability & National Aquarium Collaborate on Environmental Education / Green Schools

Programming in Project Area



Funds committed (\$350,000) to start feasibility/design study of pedestrian bridge crossing between Westport & Port Covington



### **Current Phasing**

Phase 2 - 2020-21:

- ✓ Schematic Design & Feasibility
  Analysis for 11 miles of shoreline
- ✓ Urban Design/Planning connections to surrounding neighborhoods
- √ 100% Design/CD's for first-round

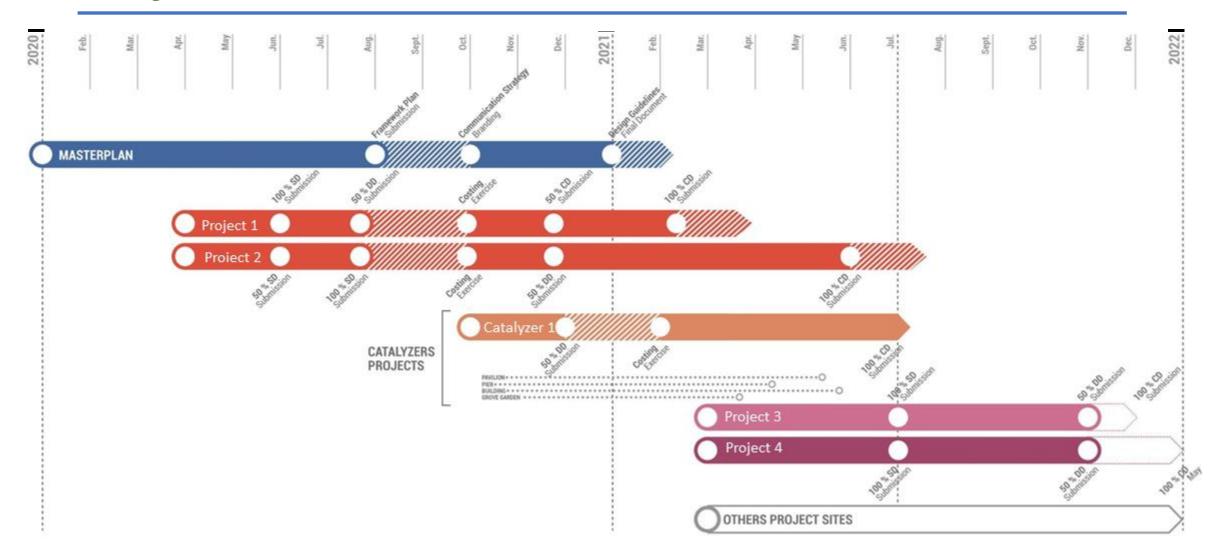
  "Priority Project(s)"

Phase 3 – 2021-Ongoing

✓ Design documents, programming, construction



### **Project Schedule**



### State and Federal Agency Meetings to Date

- Maryland Department of Natural Resources
- Maryland Port Administration
- Maryland Department of Transportation
- Governor's Office (Lt. Governor Boyd Rutherford)
- Maryland Department of the Environment
- Maryland Department of Commerce
- Maryland Department of Housing and Community Development
- Army Corps of Engineering Baltimore District

#### Also...

- Baltimore County Sustainability, Parks, Environment, Transportation (Trails)
- Del. Maggie McIntosh
- Maryland 46<sup>th</sup> Delegation

